

OP **Constructor NOPs Designer NOPs**

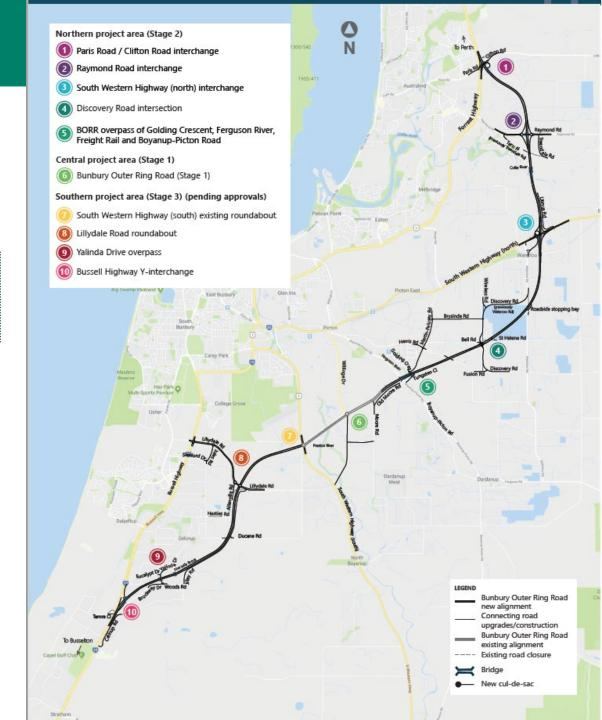




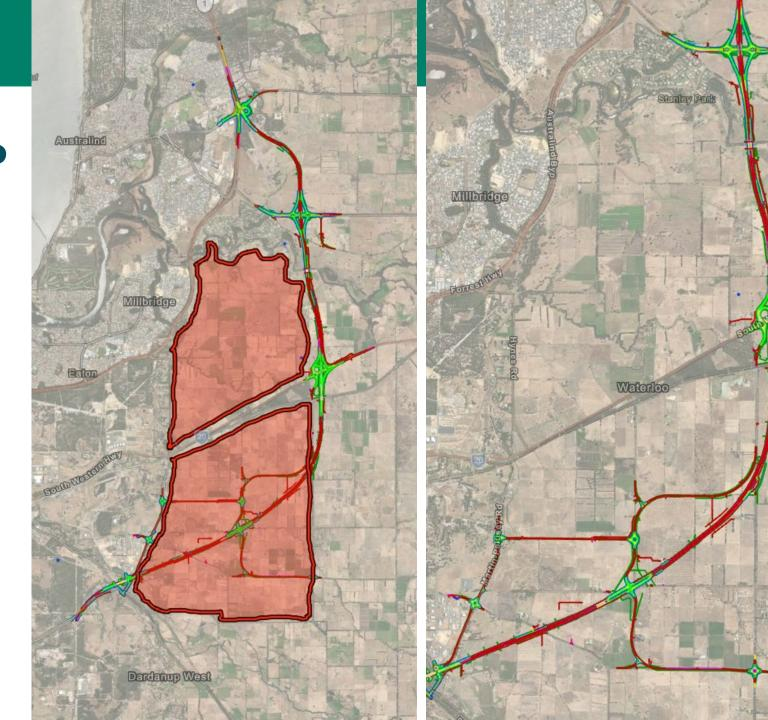




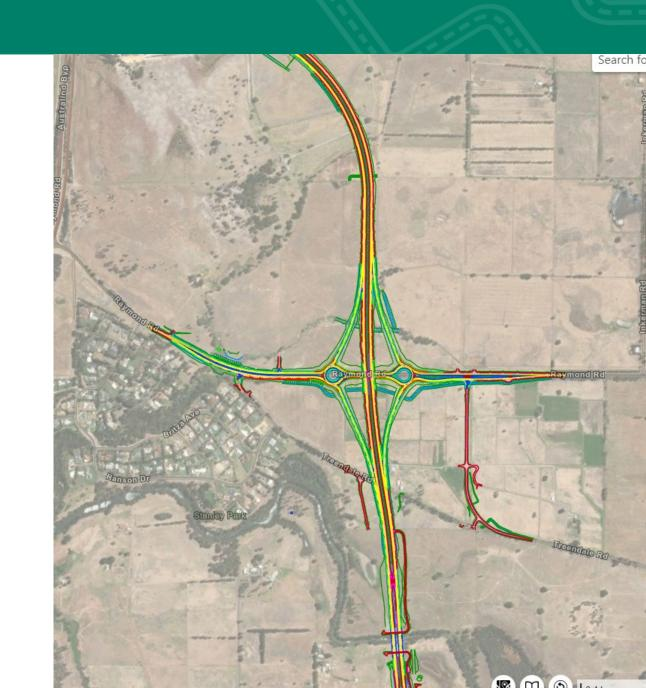
aurecon A≡COM



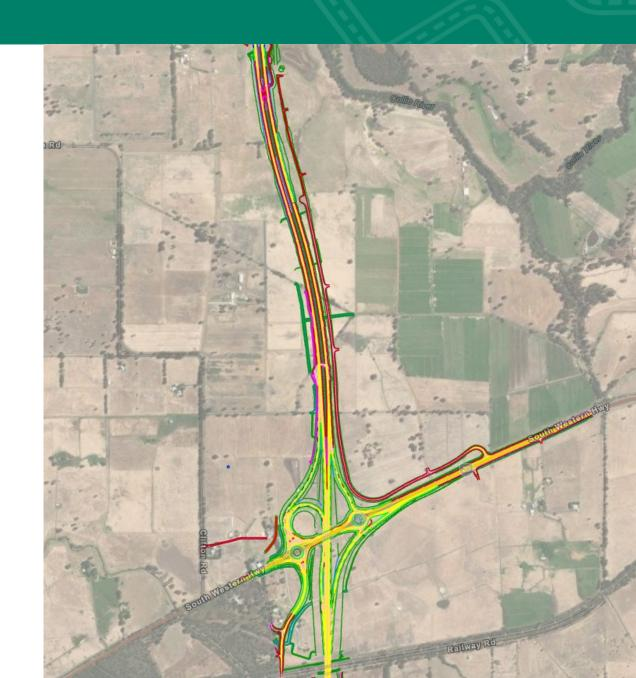
Wanju and Waterloo Proximity to BORR



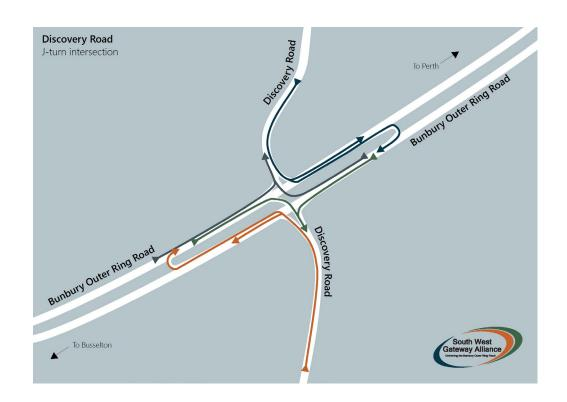
Raymond Road

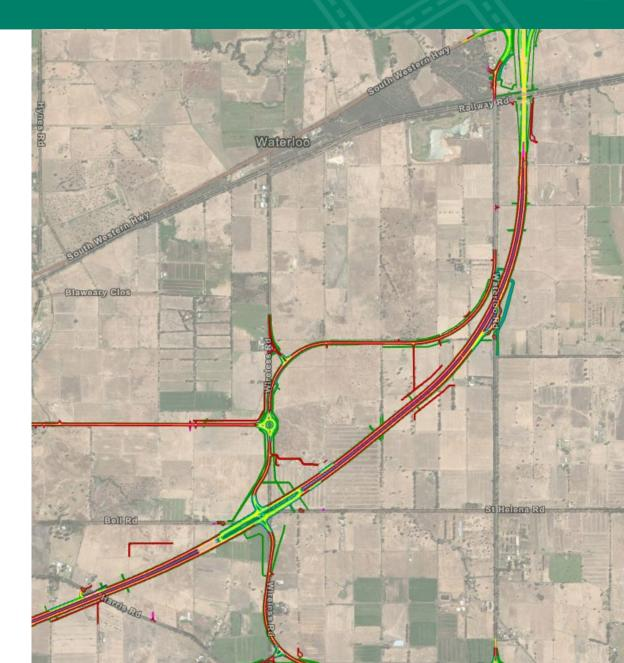


South West Highway

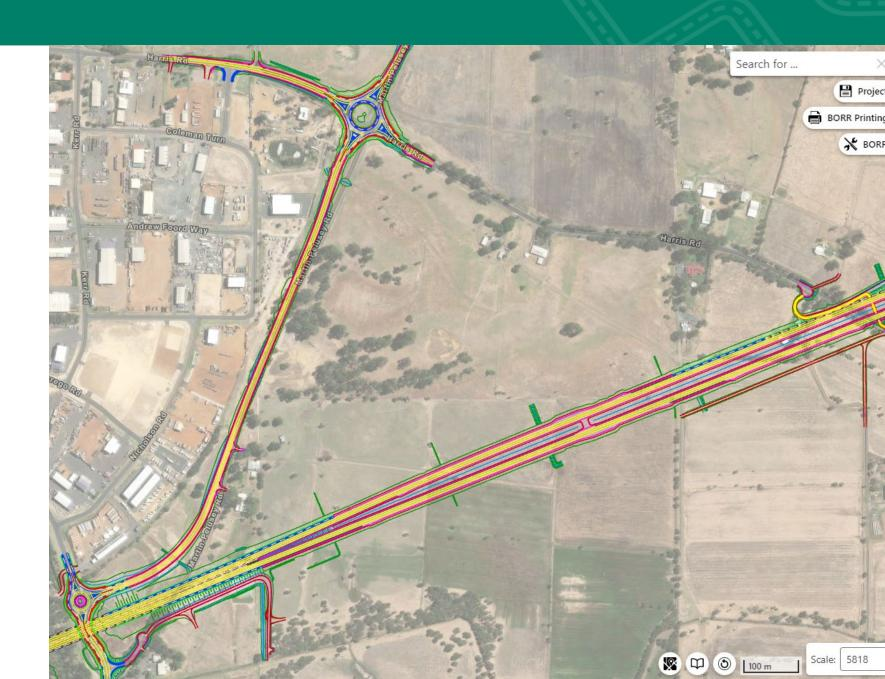


Discovery Road





Martin-Pelusey | Golding | Harris



Cycle Route to Fergusson





BUNBURY OUTER RING ROAD

Clifton Road

Section 21 | Paris Road and Clifton Road

- CAT 1 clearing completed at the Paris Rd and Clifton Rd intersection
- Commenced topsoil strip and foundation preparation where BORR meets Forrest Hwy
- Commenced excavation, foundation preparation and piling pad construction for the Paris Rd and Clifton Rd bridge (BR 1837)
- Ongoing embankment construction (direct tip)
- Installation and backfill of the relocated gas pipeline (550m of DN200 Steel HP gas)









Section 22 | Raymond Road

- Ongoing embankment construction (direct tip) on Raymond Rd intersection - ramps
- Completed rock foundation treatment on Ramp 205
- Completed cut to fill South of Collie River
- Completed foundation preparation
- Continued installation of culverts
- Completed preload embankment construction for Collie River Bridges (BR 1839 and 1840)









Section 23 South Western Highway

- Commenced piling pad construction on South Western Hwy (north) bridge (BR 1841)
- Continued import, place and compact between South Western Hwy and the rail line
- Completed foundation preparation and commenced import on South Western Hwy westbound
- Continued installation of reinforced concrete pipes north of South Western Hwy
- Preparation for large reinforced concrete box culvert installation and delivery of deep fill onsite
- Completed South West Hwy barrier installation to enable abutment box out adjacent to the highway and compaction of bridging layer









Section 24 | Discovery Road

- Completed topsoil strip and foundation preparation south of the rail line to Waterloo Rd
- Completed spine track between Railway Rd and Waterloo Rd
- Commenced excavation for the Watercorp drain adjacent to Waterloo Rd
- Completed subgrade and commenced subbase works on the main alignment 5th of Waterloo Rd
- Completed clearing and topsoil stripping works between Wireless Rd and Harris Rd
- Commenced foundation preparation between Harris Rd and Wireless Rd interchange
- Completed spine track construction between Martin-Pelusey Rd and Harris Rd
- Installation, backfill and pressure testing of the relocated gas pipeline (350m of DN150 Steel HP gas)









advertised by 8 companies

BORRjobs.com.au

23% **SWGA** employees are female

YAKA DANDJOO

graduates have successfully gained employment

13 employed on BORR

57% graduates are female

58 graduates

Remain connected to the program (83% retention rate)







Industry sustainability



Business briefings; attendees in total

\$137.5m

briefing/support

Local

business

spend

committed of

\$450m target

South West businesses have transacted with SWGA

643

Businesses registered;

South West region



Sustainability commitments

Must completed



Review, inspection and management of construction at Collie River

Aboriginal participation

Aboriginal

people

employed on

the project



Aboriginal

employees

Participated in the

Culteral Immersion

Contracts

& 3

quarantined for Aboriginal



Dedicated business briefings; attendees in total



1/7

working on the project

\$13.3m 43%

Committed of \$30m target

212.8 4569.49

Aboriginal monitoring hours

110/70

Aboriginal employment hours

Businesses registered; in the South West

Aboriginal cultural events held

Aboriginal businesses have transacted with **SWGA**

Aboriginal businesses are working on packages in excess of \$50,000



Environment and sustainability

in partnership with Main Roads

South West Gateway Alliance



Current working score / minimum target score

7/62

completed

300 statements

Heritage

Monitoring

events

completed

Community



Community presentations

222 1 Local shire presentations





Newsletter subscribers





Advisory group meetings



9/220

Landowner meetings

Land access arrangements

