OUR PLAN FOR THE FUTURE Shire of Dardanup | Council Plan 2022 - 2032



Shire of Dardanup

CONTENTS

Introduction	2
Acknowledgement of Country	3
Executive Message	3
Shire of Dardanup at a Glance	4
Priorities	6
Our Purpose	8
Our Values	9
Our Vision	10
Our Plan on a Page	11
Community	13
Environment	21
Amenity	27
Prosperity	35
Leadership	41
Resourcing the Plan	46
Developing the Plan	48
Markyt® Performance Scorecard	49
How to get involved	Back page

Introduction

Welcome to Shire of Dardanup's Council Plan. This plan combines our Strategic Community Plan and Corporate Business Plan into one succinct document.

This plan has been developed with more than 600 community members and key partners to consider:

- Where are we now?
- Where do we want to be?
- How do we get there?

This plan embraces the FUTYR® strategic planning approach, follows the Integrated Planning and Reporting Framework guidelines and satisfies a legislative requirement for all local governments to have a plan to shape the future.

This plan describes:

- A 10-year vision for the Shire of Dardanup that will set us on the path towards our longer-term 2050 Vision.
- How the Council will achieve and resource its objectives
- How success will be measured and reported



Executive Message

It is with great pride that we present the Shire of Dardanup's Council Plan 2022–2032. Developed in consultation with our community, Council and key stakeholders, this plan combines our Strategic Community Plan and Corporate Business Plan to set out the vision, aspirations and objectives for our community over the next decade.

Encompassing a broad range of places, people and activities, the Shire of Dardanup is a thriving community set across unique and varied landscapes. To ensure the area's diversity and vibrancy is preserved and enhanced into the future, the Shire adopts a robust planning environment. Our Council Plan provides a roadmap for delivering and advocating for services and facilities to meet community needs.

Community participation in various engagement activities, including workshops, surveys and advisory groups, has helped clearly define local priorities and shape the Shire's vision for the future. Our thanks go to the community members who contributed to development of this plan and supporting strategies by sharing views, opinions and voicing what matters. We have heard you, and we are excited to work together to deliver on your priorities.

We encourage the community to continue getting involved; to collaborate and partner with us as we endeavour to meet local community needs.

The Council Plan will act as a blueprint for success and we invite you to join us on the Shire of Dardanup's exciting journey over the next decade. The Shire of Dardanup acknowledges the Noongar people as the traditional owners of the land upon which the shire is situated. In doing this, we recognise and respect their continuing culture and contribution they make to the life of this region and pay our respects to their elders, past, present and emerging.





André Schönfeldt *Chief Executive Officer*



Cr Mick Bennett Shire President

Shire of Dardanup at a Glance

In everything we do, we aim to set the standard, raise the bar and be the THINK Ahead Shire. Our people are forward-thinking and dynamic with an eye to a bright future and many exciting projects on the horizon.

Nestled in the Darling Scarp and Whicher Ranges around 180 kilometres south of Perth, the Shire of Dardanup has been identified as a premier catchment for Western Australia's future urban and industrial expansion. The Shire is focused on managing this growth responsibly.

Dardanup is derived from an Aboriginal name meaning low lying ground by the water. Many natural waterways criss-cross the landscape providing refuge for South West flora and fauna, including the critically endangered Western Ringtail Possum, Southern Brown Bandicoot and Bottle-nose Dolphins.

The shire is rich in Aboriginal and European history. The original inhabitants were the Noongar people. In 1830, the Bunbury area was settled by Europeans for use as a military post and a port. The Dardanup district played a role in the export of horses and timber sleepers to India. In the late 19th and early 20th centuries the region experienced a period of growth with construction of the South Western railway line from Perth, and subsequent expansion of the timber industry.

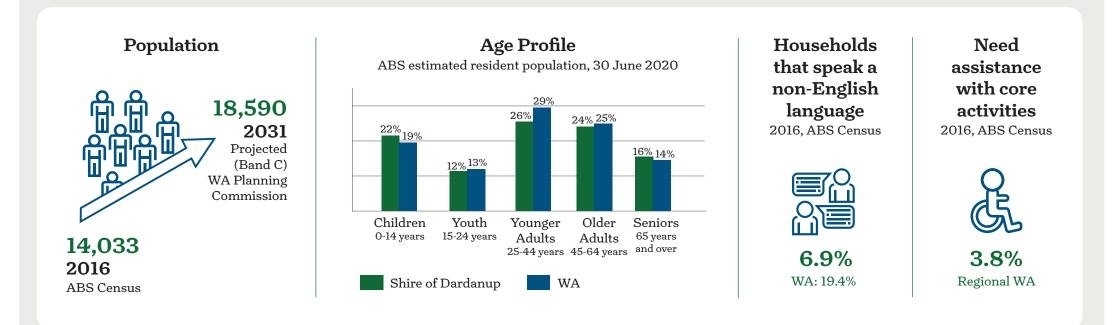
Eaton, currently the main townsite, was originally established as a riverside fishing village.


It has grown into a thriving urban area with a diverse population. It is estimated that Eaton and Millbridge will have a population of 15,000 people when fully developed.

Dardanup township has a village character, surrounded by a stunning hinterland of rolling green hills used for livestock, orchards and viticulture. Major attractions include the Ferguson Valley, Dardanup Heritage Park and Heritage Trail, Gnomesville, Crooked Brook Forest, Wellington Dam, Wellington Forest Discovery Centre and Mt Lennard Mountain Bike Trail. Ferguson Valley is increasingly known for its burgeoning wine industry, boutique breweries, art galleries, markets and eateries.

Burekup township is situated near the Collie River. Originally known as Boorekup, the town's name is derived from the Indigenous Australian name for a local wildflower. Burekup has traditionally attracted residents who service surrounding rural activities. More recently the town has been attracting new lifestyle residents who commute to nearby employment centres.

The Shire is planning a new and exciting city of Wanju to accommodate 60,000 new residents and 20,000 new homes. The Shire of Dardanup is thinking ahead. Wanju is set to re-define modern urban planning and design with a strong commitment to sustainable living practices, smart city technologies and innovative design outcomes. The nearby expansion of Waterloo Industrial Park will support strong economic growth and local jobs.





Priorities

Priorities shift over time in response to what's happening locally and globally. To provide quality of life outcomes, local government must stay abreast of and adapt to changes in the political, environmental, social, technological, economic and legal landscape. We must also respond to changing community expectations.

Global Priorities

The United Nations' Sustainable Development Goals (SDGs) provide a global roadmap to increase prosperity, end social injustice and poverty, and improve health and wellbeing, all while protecting the environment for current and future generations. 17 goals were agreed by all UN member states, including Australia. Our council will be a catalyst for change; promoting and facilitating the achievement of goals and relevant targets in the local community. Learn more about the SDGs at https://sdgs.un.org/goals.



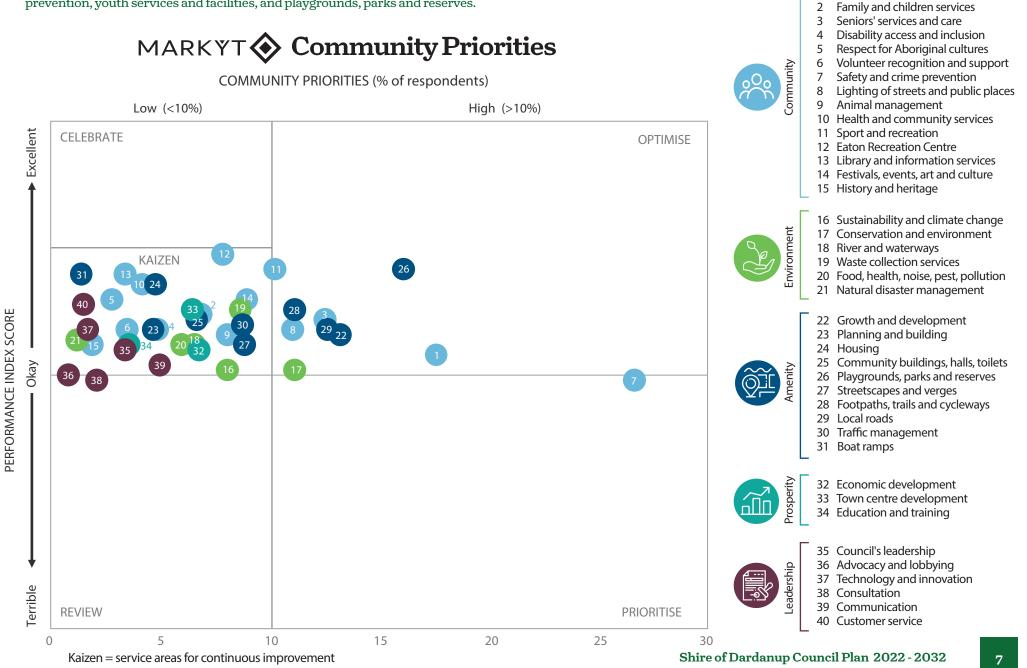
State Priorities

In 2020, the COVID-19 pandemic exposed worldwide vulnerabilities, drawing attention to the need for healthy communities and resilient economies. The State Government of Western Australia responded with a WA Recovery Plan. Learn more about the Government of Western Australia's priorities at www.wa.gov.au/government/wa-recovery.

	Community	Environment	Amenity	Pros	perity
WA Recovery Plan Here Kate Recovery Plan Here Recovery Plan Here Recovery Plan	 Supporting our most vulnerable Putting patients first 	 Investing in renewable energy and new technologies Green jobs and environmental protection 	 Building infrastructure Maintenance blitz Major road construction Building community infrastructure Housing construction 	 Driving industry development Unlocking future mining opportunities Revitalising culture and the arts Supporting small businesses Buying local 	 Growing WA's food industries Investing in our tourism sector Boosting local manufacturing Rebuilding TAFE and reskilling our workforce Building schools for the future Unlocking barriers to investment

Local Priorities

To understand local needs and priorities, the Shire of Dardanup commissioned an independent review. In 2021, 606 community members completed a MARKYT[®] Community Scorecard. The top priorities are community safety and crime prevention, youth services and facilities, and playgrounds, parks and reserves.



Youth services and facilities

Our Purpose

The Shire of Dardanup exists to meet the needs of current and future generations through an integration of environmental protection, social advancement and economic prosperity.

The Shire aims to provide effective leadership in encouraging balanced growth and development of the shire while recognising diverse community needs.

We fulfil our purpose through the following roles:



Advocate

We lead and represent the community on key issues.



Facilitate

We coordinate local groups and agencies to achieve positive community benefits.



Partner

We form strategic alliances in the interests of the community.



Provide

We provide community infrastructure, essential services and community engagement activities to meet local needs.



Fund

We help to fund organisations to deliver essential community services.



Regulate We enforce statutory requirements.

Our Values - TRACES

The Shire of Dardanup is building a culture where openness and transparency are the norm, and where we all hold ourselves accountable to deliver excellence for our customers and community.



Our Vision

The Shire of Dardanup is a healthy, self-sufficient and sustainable community, that is connected and inclusive, and where our culture and innovation are celebrated.



Our Plan on a Page

To achieve the vision, the community helped shape a plan for the future.

There are five core performance areas in this plan - Community, Environment, Amenity, Prosperity and Leadership. These areas are interrelated, and each must be satisfied to deliver excellent quality of life.

For each area, there is an overarching aspirational statement and desired outcomes. These are summarised below.

Over the following pages, we explore each area in more detail. We describe the current situation, recent achievements, what we will keep doing, and our plan for the future. "What we will keep doing" covers business as usual activities, with a focus on continuous improvement. "Our plan for the future" describes priority projects to meet local needs and objectives. When deciding on priority projects, Council considers a range of comprehensive supporting strategies and community suggestions.

	000 000		Õľ		
ASPIRATION	Community We have a safe and vibrant community that is inclusive and welcoming for all ages and interests.	Environment There is a healthy and balanced respect for the environment, while retaining our lifestyle values, community spirit and identity.	Amenity Our facilities and infrastructure make the shire an attractive and desirable place to live, work and visit.	Prosperity The shire has a vibrant, diversified economy built from our pillars of agriculture, forestry, manufacturing, mining and tourism.	Leadership We have strong civic leadership supported by responsible and transparent corporate governance.
OUTCOMES	 A safe community. A healthy and active community. Art and culture are valued and celebrated. A compassionate and inclusive community. 	 The natural environment is managed responsibly for the benefit of current and future generations. Shared responsibility for climate action. A resilient community equipped to respond to natural disasters. 	 Liveable neighbourhoods with diverse and more affordable housing. Vibrant, attractive and welcoming towns and community spaces. It is safe and easy to move around the shire. 	 A self-sufficient, fast growing and diverse economy with high local employment. A destination of choice for visitors. 	 13. The Shire's leadership group is valued and respected for being visionary, professional, equitable and accountable. 14. The community is well informed and highly engaged.





We have a safe and vibrant community that is inclusive and welcoming for all ages and interests.

Current situation

The Shire of Dardanup's investment in sport and recreation facilities, parks, playgrounds, library services, festivals and events have been well received by the local community.

In 2021, sport and recreation received a performance index score of 71 out of 100, up from 58 in 2011. Playgrounds, parks and reserves received a score of 71, up from 57 points. Library services received a score of 70, up from 63. Festivals, events, art and culture increased from 55 to 65 points.

The community would like the Council to focus on improving community safety and crime prevention, with concerns about anti-social behaviour. Community suggestions include greater police presence, better lighting and additional CCTV cameras.

Youth services are the second highest priority overall. The community would like more recreational spaces and activities for youth, and a broader range of school holiday programs.

Although the Shire is performing well with sport, recreation and leisure services and facilities, the community would like continued improvement in these areas to enhance quality of life for all ages.

Recent achievements

New skatepark and BMX pump track in Eaton

Following a series of community design workshops with local skatepark users, \$1 million was invested to construct a new skatepark and BMX pump track.

Eaton Recreation Centre improvements

Eaton Recreation Centre underwent the most significant upgrade in its 17-year history with the installation of new, state-of-the-art strength and cardio equipment. Opening times were extended and a discounted membership was introduced for people aged 80 years and over.

Leschenault Historic Walk Trail

In consultation with local Noongar elders, interpretive signage has been developed and installed along the Collie River foreshore to share and celebrate our local heritage.

Summer in Your Park

With a \$10,000 Healthway grant, the Shire launched the LiveLighter Summer in Your Park series. To help build community connection 28 free family-friendly events were hosted in parks in Burekup, Eaton and Dardanup, including outdoor movies, local musical talent and wellness activities.

#iheartdardanup COVID-19 response

To care for the community during periods of COVID-19 isolation, a dedicated Community Care Line was established to receive COVID related enquiries and to check in on residents' wellbeing, and workshops and programs were delivered online as Facebook Live events.

What we will keep doing

Council will continue to deliver and improve a range of services and facilities that contribute to achievement of the Community aspiration and outcomes.

- Youth, family and seniors programs
- Sport, recreation and leisure services
- Eaton Recreation Centre
- Skatepark and BMX Pump Track
- Disability access and inclusion
- Library services
- Festivals, arts and cultural activities
- Community events and programs
- Citizenship ceremonies
- Volunteer support services
- Animal management
- Crime prevention and safety



Our plan for the future

Outcome 1. A Safe Community.

Objectives	Priorit	y Projects	Linked Strategies	Responsible	22- 23	23- 24	24- 25	25- 26	26 +
1.1 Support the	1.1.1	Review the Community Safety and Crime Prevention Plan 2018-2023.		Manager Community Development		•			
community to feel safe while using Shire facilities and	1.1.2	Undertake Crime Prevention Through Environmental Design (CPTED) audits of Eaton Civic Centre and Sporting Hub (to include a review of lighting and CCTV).	Community Safety & Crime Prevention Plan 2018-2023; ICT Strategic Plan 2020-2030	Manager Infrastructure Planning & Design / Manager Information Services					П О
public spaces	1.1.3	Undertake Crime Prevention Through Environmental Design (CPTED) audits of Burekup townsite (to include a review of lighting and CCTV).	Community Safety & Crime Prevention Plan 2018-2023; ICT Strategic Plan 2020-2030	Manager Infrastructure Planning & Design / Manager of Information Services					0 □
	1.1.4	Advocate for Western Power to conduct a lighting audit.		Manager Infrastructure Planning & Design		•			
	1.1.5	Apply for funding for lighting improvements in priority locations through programs such as the Regional Roads Better Lighting program.		Manager Infrastructure Planning & Design / Manager Place & Community Engagement					
	1.1.6	Conduct an audit of CCTV cameras in business and public locations to map coverage and identify gaps.	ICT Strategic Plan 2020- 2030	Manager Infrastructure Planning & Design / Manager Information Services			0		
	1.1.7	Investigate options to collaborate with local businesses to establish a shared CCTV network.	ICT Strategic Plan 2020- 2030	Manager Infrastructure Planning & Design / Manager Information Services			•		

Objectives	Priorit	y Projects	Linked Strategies	Responsible	22- 23	23- 24	24- 25	25- 26	26 +
1.2 Encourage responsible animal monodoment	1.2.1	Provide a new fenced dog exercise area.	Eaton Millbridge Community Facilities Plan; Asset Management Plan – Parks & Reserves	Manager Infrastructure Planning & Design					С О
management	1.2.2	Install an animal watering station in Watson Reserve.	Asset Management Plan - Parks & Reserves	Manager Operations					
	1.2.3	Install an animal watering station in Wells Reserve.		Manager Operations					
	1.2.4	Review the Cat Local Law.		Manager Development Services / Manager Governance & HR	•				
Outcome 2	2. A he	althy and active community.							
Objectives	Priorit	y Projects	Linked Strategies	Responsible	22- 23	23- 24	24- 25	25- 26	26 +
2.1 Facilitate improved	2.1.1	Review the Public Health Plan 2021-2025.	Public Health Plan 2021-2025	Manager Development Services				•	
access to health and community	2.1.2	Advocate for a regional health campus to be constructed in Wanju.	Shire of Dardanup Vision 2050	Chief Executive Officer	•	•	•	•	•
services	2.1.3	Advocate for high quality integrated healthcare services.	Public Health Plan 2021- 2025	Manager Community Development	•	•	•	•	•
	2.1.4	Advocate with organisations to provide information to our communities.	Public Health Plan 2021- 2025	Manager Community Development	•	•	•	•	•
2.2 Increase participation in sport, recreation and leisure activities	2.2.1	Implementation of the Sport and Recreation Plan in line with the Asset Management Plans.	Eaton Millbridge, Burekup, Dardanup Community Facilities Plan; Sport & Recreation Plan Part A 2020- 2030; Asset Management Plan - Buildings		•	•	•	•	•

Objectives	Priorit	y Projects	Linked Strategies	Responsible	22- 23	23- 24	24- 25	25- 26	26 +
2.2 Increase participation in sport, recreation and leisure activities	2.2.2	Advocate to State Government (DBCA) to develop Mt Lennard mountain bike trails.	Sport & Recreation Plan Part A 2020-2030; Eaton Millbridge Community Facilities Plan	Chief Executive Officer	•	•	•	•	•
	2.2.3	Advocate for expansion of the Eaton Recreation Centre with 6 indoor courts to remain the home of the SW Slammers and SW Jets.	Sport and Recreation Plan Part A 2020-2030	Manager Recreation Centre			•	•	•
	2.2.4	Acquire land to enable future expansion of Wells Recreation Reserve (3ha site to the west of the existing oval).	Sport & Recreation Plan Part A 2020-2030; Dardanup Community Facilities Plan 2021	Manager Infrastructure Planning & Design					0
Outcome 3	8. Art a	and culture are valued and celebra	ted.						
Objectives	Priorit	y Projects	Linked Strategies	Responsible	22- 23	23- 24	24- 25	25- 26	26 +
3.1 Grow participation in arts,	3.1.1	Implementation of the Place and Community Plan 2020-2030 based on annual funding allocations.	Place & Community Plan 2020-2030	Manager Community Development	•	•	•	•	•
culture and community events	3.1.2	Review available event management system.	ICT Strategic Plan 2020- 2030	Manager Information Services		•			
3.2 Promote and celebrate diversity	3.2.1	Collaborate with Reconciliation Australia to prepare a Shire specific Reconciliation Action and Aboriginal Engagement Plan.	Place & Community Plan 2020-2030	Manager Community Development		•			

Outcome 4	ł. A co	ompassionate and inclusive con	nmunity.						
Objectives	Priori	ty Projects	Linked Strategies	Responsible	22- 23	23- 24	24- 25	25- 26	26 +
4.1 Assist young people to reach their potential	4.1.1	Contribute to the development of a collaborative Greater Bunbury Youth Strategy.	Shire of Dardanup - Vision 2050; Place & Community Plan 2020-2030	Manager Community Development		•			
4.2 Support vulnerable groups,	4.2.1	Review the Disability Access and Inclusion Plan every 5 years in accordance with the Disability Services Act 1993.	Place & Community Plan 2020-2030	Manager Community Development	•				•
including aged persons and those with disability	4.2.2	Provide criteria and assessment for including accessible play equipment in identified areas for development and renewal in line with Asset Management Plans.	Parks & Reserves Asset Management Plan	Manager Infrastructure, Planning & Design		•	•	•	•
4.3 Increase involvement in volunteering	4.3.1	Implement volunteering strategies identified in the Place and Community Plan.	Place and Community Plan 2020-2030	Manager Community Development	•	•	•	•	•







Cal

There is a healthy and balanced respect for the environment, while retaining our lifestyle values, community spirit and identity.

Current situation

The Shire of Dardanup is mindful of the growing importance of sustainability and the Shire's role in protecting and preserving natural assets.

A large proportion of the shire falls within National Parks or State Forests that are managed by Federal and State Government agencies. There are many natural bodies of water to care for too, including Collie River, Ferguson River, Crooked Brook, Joshua Creek and Millar's Creek. The Shire is committed to collaborating with key partners to conserve these natural assets.

The community is calling for more focus on conservation and environmental management, and increased awareness and adoption of sustainable practices. These areas scored 51 out of 100 in the MARKYT® Community Scorecard. Efforts to maintain and enhance the river and waterways scored slightly higher at 56 out of 100.

The community would like more community education on sustainable practices and greater use of green energy sources. They would also like more innovative and sustainable waste management solutions, and greater involvement in long-term waste management planning to ensure decisions are in the best interests of local residents.

Recent achievements

Leicester Reserve Possum Sanctuary

A new sanctuary is helping to rescue Western Ringtail Possums from the brink of extinction. The project was managed by the Leschenault Catchment Council with support from the Shire of Dardanup, a \$20,000 funding grant from WIRES and Landcare Australia, and a team of local volunteers.

Kalgulup Regional Park management plan

This plan was developed to sustainably manage Kalgulup Regional Park's unique natural and cultural values while allowing an appropriate level of recreational use by the community.

More waste diverted from landfill

A new 3 bin FOGO service was introduced in October 2021, helping the community to increase the amount of household rubbish diverted from landfill.

Investing in solar energy

96 solar panels were installed on the roof of the new Eaton Bowling Club/Eaton Senior Citizens Centre, saving an estimated 41.5t in CO2 emissions every year.

New infrastructure to manage natural disasters

In January 2020, the Shire opened the new \$600,000 purpose-built Dardanup Central Bushfire Brigade Building with State Government funding. The Waterloo Bushfire Brigade Building also received a \$490,000 renovation and extension.

What we will keep doing

Council will continue to deliver and improve a range of services and facilities that contribute to achievement of the Environment aspiration and outcomes.

- Waste management
- Waste education
- Environmental management
- Management of Kalgulup Park
- Weed management
- Storm water drainage
- Adoption of renewable energy
- Mosquito management
- Emergency management
- Coastal hazard management
- Firebreaks



Our plan for the future

Outcome 5. The natural environment is managed responsibly for the benefit of current and future generations.

Objectives	Priority Projects	Linked Strategies	Responsible	22- 23	23- 24	24- 25	25- 26	26 +
5.1 Care for natural habitats and waterways to preserve native and endangered fauna and flora	5.1.1 Finalise the Coastal Hazard Risk Management and Adaptation Plan (CHRMAP), including consideration for stabilisation works and suggested treatments to prevent erosion of the riverbank along Eaton Foreshore.	Eaton Millbridge Community Facilities Plan; Lower Collie River Erosion Management Plan; Coastal Hazard Risk Management and Adaptation Plan	Manager Development Services	•				
5.2 Manage environmental health concerns, including noise and mosquitos	5.2.1 Partner with adjoining Local Governments and State Government agencies to provide an integrated approach to mosquito management.	Public Health Plan 2021-2025	Manager Development Services	•	•	•	•	•

Outcome 6. Shared responsibility for climate action.

Objectives	Priority Projects	Linked Strategies	Responsible	22- 23	23- 24	24- 25	25- 26	26 +
6.1 Increase awareness	6.1.1 Partner with the Peron M Partnership to adopt a re climate action.		Director Sustainable Development	•	•	•	•	•
and adoption of sustainable practices	6.1.2 Develop a sustainability clear targets and expecta living.	Shire of Dardanup - Vision 2050	Director Sustainable Development		•			
	6.1.3 Advocate for a research of in sustainability to be loc Dardanup.	Shire of Dardanup - Vision 2050	Chief Executive Officer	•	•	•	•	•
	6.1.4 Undertake a sustainabili Eaton Recreation Centre recommendations.		Manager Infrastructure Planning & Design				0	

Objectives	Priority	7 Projects	Linked Strategies	Responsible	22- 23	23- 24	24- 25	25- 26	26 +
	6.1.5	Undertake a sustainability audit of Dardanup Civic Precinct and provide recommendations.		Manager Infrastructure Planning & Design				0	
	6.1.6	Develop a policy for sustainable council buildings and infrastructure design that supports environmentally sustainable design, construction and maintenance of Council infrastructure.		Manager Development Services; Manager Assets			•		
6.2 Adopt innovative and more sustainable waste management solutions	6.2.1	Review the long-term waste management strategy to ensure plans are in the best interests of the local community.		Manager Operations		•			
6.3 Work towards net zero carbon	6.3.1	Scope opportunities to introduce green energy sources in Shire facilities.		Manager Assets					0
emissions	6.3.2	Consider options to use electric or hydrogen vehicles.		Deputy Chief Executive Officer		•	•	•	•
	6.3.3	Advocate for Western Power to convert street lights to LED lights.		Chief Executive Officer			•	•	•
Outcome 7. A	resilie	nt community equipped to respon	d to natural disas	ters.					
Objectives	Priority	7 Projects	Linked Strategies	Responsible	22- 23	23- 24	24- 25	25- 26	26 +
7.1 Minimise risks and impacts from fires, floods, heat waves, and other natural disasters	7.1.1	Review all Asset Management Plans – to minimize risks and impacts from natural disasters including future artificial intelligence systems.	Asset Management Plans	Manager Operations; Manager Assets; Manager Development Services					







Our facilities and infrastructure make the shire an attractive and desirable place to live, work and visit.

Current situation

The Shire of Dardanup is one of the leading councils for managing growth and development, providing planning and building approvals, and enabling access to housing that meets local community needs. The overall place to live score increased by 10 points between 2011 and 2021.

These core strengths will be important for assisting a fastgrowing community, with the new city of Wanju expected to attract 60,000 new residents and almost 20,000 new homes.

The community would like the Shire to continue its focus on balanced and sustainable growth – minimising urban sprawl and protecting native trees and shrubs.

Local roads, footpaths and cycleways are strong performers relative to other councils, but remain a priority area for continuous improvement. The community would like the Shire to prioritise road safety, connectivity and traffic flow, and extending the network of footpaths and cycleways.

Playgrounds, parks and reserves are also strong performers with a performance score of 71, up from 57 in 2011. While this is slightly ahead of the industry average, it is 15 points behind the industry leader. The community would like a new, large playground in Millbridge, more age-appropriate playground equipment and nature play spaces.

Recent achievements

State Government supports future growth

The State Government agreed to changes in land use for the Wanju and Waterloo districts, approving Structure Plans and Greater Bunbury Region Scheme Amendments to support population and economic growth.

Peninsula Lakes playground

A new pirate themed playground was constructed in Peninsula Lakes Park with various play equipment, shade sails, seating and kickaround goals.

Improved pedestrian access

The Shire upgraded, extended and improved a number of footpaths, including the construction of a pedestrian crossing over the railway line in Dardanup.

Better roads and bridges

The Shire invested in the extension of Eaton Drive, reconstruction and widening of Venn Road and Harris Road, and repair of Panizza Road bridge.

What we will keep doing

Council will continue to deliver and improve a range of services and facilities that contribute to achievement of the Amenity aspiration and outcomes.

- Planning and building approvals
- Town centre development
- Streetscapes
- Playgrounds, parks and reserves
- Collie River foreshore
- Community halls and facilities
- Roads, crossovers and bridges
- Traffic management
- Parking management
- Cycling networks
- Footpaths and trails



Our plan for the future

Outcome 8. Liveable neighbourhoods with diverse and more affordable housing. 22-23-24-25-26 **Objectives Priority Projects Linked Strategies** Responsible 23 24 25 26 + 8.1 8.1.1 Review the Local Planning Scheme in Manager Development accordance with regulatory requirements. Services Support responsible planning and 8.1.2 Review the Local Planning Strategy in Manager Development development accordance with regulatory requirements. Services 8.1.3 Develop and adopt Development Contribution Director Sustainable Plans for Wanju and Waterloo. Development 8.1.4 **Review the Development Contribution Plans** Director Sustainable for Dardanup and Dardanup West. Development 8.1.5 Develop a policy for heritage buildings and Manager Development Services places. 8.2 8.2.1 Advocate for government and service Chief Executive Officer providers to provide appropriate utility Advocate for adequate utility infrastructure. infrastructure Advocate for Black Spot Mobile Funding to Chief Executive Officer 8.2.2 to support improve mobile coverage in Dardanup, and a growing for residents in lower Ferguson Valley on community and Ferguson Rd. economy 8.3.1 Develop a prospectus for the Wanju Director Sustainable 8.3 Residential Development Area. Advocate for Development more affordable and diverse housing

Objectives	Priori	ty Projects	Linked Strategies	Responsible	22- 23	23- 24	24- 25	25- 26	26 +
9.1 Strengthen	9.1.1	Develop the Burekup Place Plan.		Director Sustainable Development		•			
the vibrancy of our town centres	9.1.2	Develop the Ferguson Valley Place Plan.		Director Sustainable Development			•		
9.2 Provide an urban tree canopy and	9.2.1	Review the verge treatment policy and process of approval to encourage businesses and residents to improve the appearance, maintenance and safety of private verges.		Manager Assets		•			
attractive streetscapes	9.2.2	Provide streetscape enhancements in support of the Council Drive realignment.	Eaton Millbridge Community Facilities Plan; Asset Management Plan Roads & Bridge	Manager Infrastructure Planning & Design			0		
	9.2.3	Upgrade the streetscape on Eaton Drive islands and verges.	Eaton Millbridge Community Facilities Plan; Asset Management Plan - Parks & Reserves	Manager Operations				0 □	O D
9.3 Provide quality community	9.3.1	Construct the new Shire of Dardanup Library, Administration and Community Centre.	Eaton Millbridge Community Facilities Plan; Asset Management Plan - Buildings	Director Sustainable Development; Manager Infrastructure Planning & Design	•	•			
facilities	9.3.2	Scope requirements to renovate the Shire office in Dardanup with consideration for alternative uses.	Dardanup Community Facilities Plan 2021; Asset Management Plan - Buildings	Manager Assets			•		
	9.3.3	Scope requirements to renovate Dardanup Hall.	Dardanup Community Facilities Plan 2021; Asset Management Plan - Buildings	Manager Assets	•		•		
	9.3.4	Construct new toilets in East Millbridge.	Eaton Millbridge Community Facilities Plan	Manager Infrastructure Planning & Design					0

Objectives	Priorit	y Projects	Linked Strategies	Responsible	22- 23	23- 24	24- 25	25- 26	26 +
9.4 Provide quality parks and playgrounds	9.4.1	Construct a new playground for young children in East Millbridge.	Eaton Millbridge Community Facilities Plan	Manager Infrastructure Planning & Design	•	•			
	9.4.2	Implement the Carramar Park Master Plan to incorporate play equipment, picnic facilities, pathways and drainage.	Asset Management Plan - Parks & Reserves	Manager Infrastructure Planning & Design		•			
	9.4.3	Find and implement a water solution for Eaton Oval and Foreshore.	Eaton Millbridge Community Facilities Plan	Manager Infrastructure Planning & Design	•	•	•		
	9.4.4	Provide landscaping, lighting and reticulated power at Eaton Foreshore (Stage 3).	Eaton Millbridge Community Facilities Plan; Eaton Foreshore Community & Civic Master Plan	Manager Infrastructure Planning & Design					О
	9.4.5	Provide hard landscaping and amenities at Peninsula Lakes Park (Stage 3).	Eaton Millbridge Community Facilities Plan; Asset Management Plan - Parks & Reserves	Manager Infrastructure Planning & Design					0
	9.4.6	Establish new public open space on Collie River foreshore in Millbridge/Southbank, subject to subdivision development.	Eaton Millbridge Community Facilities Plan	Manager Infrastructure Planning & Design					0
	9.4.7	Advocate for the Department of Education to provide shared public open spaces when planning a new school for East Millbridge (Stage 2).	Eaton Millbridge Community Facilities Plan	Chief Executive Officer					•
	9.4.8	Install a new water filtration system and storage tanks at Glen Huon Reserve in Eaton.	Eaton Millbridge Community Facilities Plan; Asset Management Plan – Parks & Reserves	Manager Infrastructure Planning & Design					0

Objectives	Priority	Projects	Linked Strategies	Responsible	22- 23	23- 24	24- 25	25- 26	26 +
9.5 Provide safe and accessible access to waterways for recreational activities	9.5.1	Review and improve lighting at the Eaton Foreshore boat ramp.		Manager Infrastructure Planning & Design					
	9.5.2	Investigate requirements for fish cleaning stations.		Manager Infrastructure Planning & Design			•		
	9.5.3	Investigate opportunities to improve recreational access to Collie River at Leicester Reserve in Eaton.		Manager Infrastructure Planning & Design				•	
Outcome 1	0. It is	safe and easy to move around	the Shire.						
Objectives	Priority Projects		Linked Strategies	Responsible	22- 23	23- 24	24- 25	25- 26	26 +
10.1 Provide a safe active transport network to encourage more walking and cycling	10.1.1	Collaborate with the Department of Transport and neighbouring Local Governments to facilitate implementation of the Bunbury- Wellington 2050 Cycling Strategy.	Sport & Recreation Plan Part A 2020-2030; Bunbury- Wellington 2050 Cycling Strategy	Manager Infrastructure Planning & Design		•			
	10.1.2	Investigate opportunities to construct a footbridge over Millars Creek in Millbridge .		Manager Infrastructure Planning & Design				0	
	10.1.3	Complete renewal and upgrade pathway works in accordance with the Pathway Asset Management Plan.		Manager Operations	0	0 □	0 □	0 □	О П
10.2 Advocate for improved access to public and shared transport services	10.2.1	Advocate for an effective high speed rail link with Perth.	Shire of Dardanup - Vision 2050	Chief Executive Officer	•	•	•	•	•
	10.2.2	Advocate for enhanced commuter passenger rail services and bus services.		Chief Executive Officer	•	•	•	•	•
	10.2.3	Develop an Integrated Transport Plan that encourages and supports the use of alternative types of transport.		Director Infrastructure					

Objectives	Priority Projects		Linked Strategies	Responsible	22- 23	23- 24	24- 25	25- 26	26 +
10.3 Improve road safety, connectivity and traffic flow	10.3.1	Promote WALGA's Silver Ribbons Road Safety campaign and other road safety initiatives through the Shire's communication channels.		Director Infrastructure	•	•	•	•	•
	10.3.2	Advocate for Main Roads WA to improve safety at the Forrest Highway and Eaton Drive intersection after completion of the Bunbury Outer Ring Road.	Eaton Millbridge Community Facilities Plan	Director Infrastructure			•	•	
	10.3.3	Advocate for Main Roads WA for an appropriate speed limit on Boyanup Picton Road after completion of the Bunbury Outer Ring Road.		Manager Infrastructure Planning & Design			•	•	
	10.3.4	Scope requirements for new traffic treatments along Eaton Drive.	Eaton Millbridge Community Facilities Plan; Asset Management Plan - Roads & Bridge	Manager Infrastructure Planning & Design		•			
	10.3.5	Complete renewal and upgrade road works in accordance with the Road Asset Management Plan.	Asset Management Plan - Roads	Manager Infrastructure Planning & Design ; Manager Operations	•				
	10.3.6	Advocate for the Water Corporation to widen Bridge 5210 on Moore Road over Gavins Gully Drain.		Manager Infrastructure Planning & Design			•		
10.4 Provide sufficient parking	10.4.1	Improve car parking at Wells Recreation Reserve (Stage 1 & 2).	Dardanup Community Facilities Plan 2021	Manager Infrastructure Planning & Design	•				0
	10.4.2	Modify Pratt Road car park (opposite Eaton Bowling Club).	Eaton and Millbridge Community Facilities Plan	Manager Infrastructure Planning & Design	٠				
	10.4.3	Upgrade parking on Charlotte Street - Dardanup Main Street.	Dardanup Community Facilities Plan 2021	Manager Infrastructure Planning & Design					0





The shire has a vibrant, diversified economy built from our pillars of agriculture, forestry, manufacturing, mining and tourism.

Current situation

The Shire of Dardanup has a strong economy, with the Gross Regional Product valued at \$773 million in 2021. It is rated as the industry leader as a place to own or operate a business, with a score of 71 out of 100 in the MARKYT[®] Community Scorecard.

The Shire is planning for economic growth and diversification to support a fast-growing community. It is progressing Waterloo Industrial Park, building strategic alliances with industry groups, local businesses and government agencies, seeking to attract significant investments to the region, and advocating for improved infrastructure, utilities and telecommunications.

Current efforts in these areas are appreciated by the community. Economic development, including efforts to attract investors, attract and retain businesses, grow tourism and create job opportunities received a score of 55 out of 100 in the MARKYT® Community Scorecard. While this may seem low, it is 11 points ahead of the industry average. The Shire will continue finding ways to meet community needs and expectations for economic growth and development.

As a place to visit, the local community scores the Shire of Dardanup 72 out of 100. This is 4 points ahead of the industry average but trails the industry leader by 16 points. The community would like the Shire to improve local infrastructure and place marketing to attract more visitors.

Recent achievements

Bunbury Geographe Tourism Partnership

The Shire joined this partnership to help build the region's image, drive visitation and boost the economy. Recent activities include Lost and Found 2021 where 20 unique events were provided to attract lovers of live music and local produce.

Ferguson Valley directional signage

Council developed a new directional signage policy to assist in promoting the Ferguson Valley brand with improved safety, cohesion and compliance with relevant standards and guidelines.

Support for Ferguson Valley Marketing Inc

Funding was provided to this not-for-profit, membership based, local tourism organisation to help attract visitors to Ferguson Valley and surrounds.

Bull and Barrel Festival

The Shire has been a long-term sponsor of this festival which is arranged by a committee of local volunteers. The festival attracts around 20,000 visitors each year.

Gnomesville enhancements

The Gnomesville Master Plan is being progressed to improve local tourism attractions. In 2019, the Shire planted 950 seedlings to improve landscaping and in 2020 a new bus pull-in bay, pathways, formal crossover to the car park, and new toilets were constructed.

What we will keep doing

Council will continue to deliver and improve a range of services and facilities that contribute to achievement of the Prosperity aspiration and outcomes.

- Economic development
- Place marketing
- Bunbury Geographe Tourism Partnership



Our plan for the future

Outcome 11. A self-sufficient, fast growing and diverse economy with high local employment.

Objectives	Priorit	y Projects	Linked Strategies	Responsible	22- 23	23- 24	24- 25	25- 26	26 +
11.1 Support industry and business growth	11.1.1	Partner with WALGA's South West Country Zone and Bunbury Geographe Economic Alliance to attract major investment in the region.		Chief Executive Officer	•	•	•	•	
growth	11.1.2	Continue membership of Bunbury Geographe Chamber of Commerce and Industry and Bunbury Geographe Economic Alliance to build strategic alliances with industry groups, local businesses and government agencies.		Chief Executive Officer	•	•	•	•	
	11.1.3	Develop a prospectus for local industrial areas to attract new and emerging industries.		Chief Executive Officer		•			
	11.1.4	Liaise with the State Government to develop the South West Food Processing Precinct within the Waterloo Industrial Park. The precinct would attract major industries associated with processing and adding value to agricultural produce to ensure the sustainability of food producing industries in the South-West region.	Shire of Dardanup - Vision 2050	Chief Executive Officer			•		
	11.1.5	Liaise with the State Government, Federal Government and industry groups for an advanced manufacturing hub in the Waterloo Industrial Park and an intermodal terminal.	Shire of Dardanup - Vision 2050	Chief Executive Officer				•	
	11.1.6	Provide a MakerSpace innovation hub within the new administration building.	ICT Strategic Plan 2020-2030	Manager Community Development; Manager Information Services					

Objectives	Priorit	y Projects	Linked Strategies	Responsible	22- 23	23- 24	24- 25	25- 26	26 +
11.2 Encourage life- long learning	11.2.1	Facilitate the delivery of education and training courses in the new Eaton Library and Eaton Community Hub.		Manager Community Development			•		
	11.2.2	Facilitate opportunities for youth work experience and employment at the Shire of Dardanup.		Manager HR & Governance	•	•	•	•	•
Outcome 12	2. A de	stination of choice for visitors.							
Objectives	Priorit	y Projects	Linked Strategies	Responsible	22- 23	23- 24	24- 25	25- 26	26 +
12.1 Grow visitor numbers by	12.1.1	Fund the Bunbury Geographe Tourism Partnership to promote the region and attract visitors to the Shire of Dardanup.		Chief Executive Officer	•	•	•	•	
improving tourism infrastructure, experiences	12.1.2	Fund Ferguson Valley Marketing Inc to operate the Ferguson Valley Visitor Centre and undertake visitor servicing.		Chief Executive Officer	•	•	•	•	
and marketing	12.1.3	Develop a prospectus that encourages tourism investment within the Shire.		Manager Community Development; Chief Executive Officer					
	12.1.4	Review visitor signage and information needs across the Shire, including welcome signage in Noongar language/s.		Manager Infrastructure Planning & Design			•		
	12.1.5	Introduce free WIFI access points at Dardanup and Eaton libraries.	ICT Strategic Plan 2020-2030	Manager Information Services					0
	12.1.6	Investigate a digital visitor portal within the Eaton Fair precinct.					0		
	12.1.7	Partner with DBCA to promote existing and future mountain bike, bushwalking, and art trails within the Wellington National Park and Ferguson Valley through the Collie Wambenger Trails App.	Sport & Recreation Plan Part A 2020-2030; Eaton Millbridge Community Facilities Plan	Chief Executive Officer		•			







We have strong civic leadership supported by responsible and transparent corporate governance.

Current situation

The Shire of Dardanup's leadership, governance and value for money scores are above industry average in the MARKYT® Community Scorecard.

The community feels the Shire has been improving in the development and communication of a clear vision for the future. Level of agreement improved from 36% to 48% between 2011 and 2021, and is now 13% points ahead of the industry average.

There is need to improve community engagement. Community consultation received a score of 49 and communication scored 52 out of 100.

Council realises it must find more effective ways to raise community awareness, knowledge and understanding of Shire activities. It must also improve the way it involves the community in Council decision-making.

The community has requested more regular updates across various platforms and a new website with more straightforward navigation. Engagement needs to be more inclusive where everyone has a chance to be heard.

Recent achievements

A vision for 2050

Council engaged the community to develop a blue print for the future. Vision 2050 describes the community's aspirations for major projects to deliver a more healthy, selfsufficient and sustainable community that is connected and inclusive, and where our culture and innovation are celebrated.

High community engagement

In 2022, the Shire invited all community members aged 14 years and older to participate in a community survey. Over 600 community members completed a MARKYT® Community Scorecard, evaluating more than 40 service areas and submitting 22,300 words with their ideas and suggestions on how the Shire of Dardanup could be improved.

New advisory groups

A series of place-based and topic-based advisory groups were established to inform Councillors and the Shire's administration about community views on proposals aligned with the groups' objectives. The groups are composed of Councillors, community members and key stakeholders.

A new and improved website

The Shire will launch a new website on 1 July 2022 to improve communication and access to online services.

What we will keep doing

Council will continue to deliver and improve a range of services and facilities that contribute to achievement of the Leadership aspiration and outcomes.

- Council's leadership
- Advocacy and lobbying
- Governance
- Strategy and risk management
- Financial management
- Information technology
- Human resource management
- Workplace health and safety
- Community engagement
- Marketing and communications

41

Customer service



Our plan for the future

Outcome 13. The Shire's leadership group is valued and respected for being visionary, professional, equitable
and accountable.

Objectives	Priority Projects	Linked Strategies	Responsible	22- 23	23- 24	24- 25	25- 26	26 +
13.1. Adopt best practice governance	13.1.1 Conduct a major review of the Strategic Community Plan once every four years, and a minor review once every two years.		Deputy Chief Executive Officer		•		•	
	13.1.2 Conduct an annual review of the Council Plan (Corporate Business Plan elements).		Deputy Chief Executive Officer	•	•	•	•	•
	13.1.3 Conduct an annual review of Council's Long Term Financial Plan (including Asset Management Plans, Workforce Plan and other strategic plans).		Deputy Chief Executive Officer	•	•	•	•	•
	13.1.4 Undertake a biennial community survey to benchmark service levels and map community priorities.		Manager Community Development	•		•		
13.2 Manage the Shire's resources responsibly	13.2.1 Perform a Rating Strategy review every 4 years, to integrate with the Strategic Community Plan full review.		Deputy Chief Executive Officer	•				•
	13.2.2 Undertake a biennial employee engagement survey.		Manager HR & Governance		•		•	
	13.2.3 Develop an Organisational Development Plan and Training Register for all staff.		Manager HR & Governance					

44

Objectives		Priority Projects	Linked Strategies	Responsible	22- 23	23- 24	24- 25	25- 26	26 +
13.3 Investigate and adopt innovative	13.3.1	Scope opportunities for cloud migration of targeted applications.	ICT Strategic Plan 2020- 2030	Manager Information Services		•	•		
and SMART technologies to improve business efficiencies and	13.3.2	Review opportunities for online facilities booking.	ICT Strategic Plan 2020- 2030	Manager Information Services		•			
the customer experie	13.3.3	Develop an Internet of Things (IoT) Plan.	ICT Strategic Plan 2020- 2030	Manager Information Services					
	13.3.4	Implement a contemporary enterprise resource planning (ERP) system to manage and integrate day-to-day business activities such as accounting, procurement, project management, risk management and compliance.	ICT Strategic Plan 2020- 2030	ERP Project Manager; Manager Information Services; Deputy Chief Executive Officer		•	0	0	
13.4 Foster strategic alliances and resource	13.4.1	Participate in regional initiatives through the Bunbury Geographe Group of Councils to address emerging, overlapping and interconnected issues and initiatives.	Place & Community Plan 2020-2030	Chief Executive Officer	•	•	•	•	•
sharing opportunities	13.4.2	Participate in the WALGA South West Zone.		Chief Executive Officer	•	•	•	•	•

Outcome 14. The community is well informed and highly engaged.									
Objectives		Priority Projects	Linked Strategies	Responsible	22- 23	23- 24	24- 25	25- 26	26 +
14.1. Increase community awareness,	14.1.1	Communicate the Shire's vision and communicate the progress towards achieving the vision.	Communications Plan 2021	Communications Officer (Media)	•	•	•	•	•
knowledge and understanding of Shire activities and	14.1.2	Review the Social Media Policy and Procedure.		Communications Officer (Media)	•		•		•
key messages	14.1.3	Share information with members of Council Advisory Groups.	Communications Plan 2021	Communications Officer (Media)	•	•	•	•	•
	14.1.4	Provide multilingual communications and access to translation services via the Shire's website.	Communications Plan 2021	Communications Officer (Media)					
14.2 Ensure equitable, inclusive and	14.2.1	Engage the Youth Advisory Group in the planning, design and activation of local spaces and places.	Place and Community Plan 2020-2030	Manager Community Development	•	•	•	•	
transparent engagement and decision- making	14.2.2	Build relationships with Aboriginal and Torres Strait Islander peoples, communities and organisations within the local area.	Place and Community Plan 2020-2030	Manager Community Development	•	•	•	•	

Resourcing the Plan

Strong commitment to value

The Shire is committed to providing the community with value for money. Long term financial planning and annual budgeting is undertaken to responsibly manage expenditure. Shire services, facilities and special projects are funded through various revenue streams. This includes grants from State and Federal governments, Lotterywest and others, rates, fees and charges, and cash reserves.

Please see the Shire of Dardanup's Long Term Financial Plan at www.dardanup.wa.gov.au for more information.

An engaged and well supported workforce

The Shire is committed to attracting, training and retaining a skilled and engaged workforce to achieve the outcomes in the Council Plan. The Workforce Plan is regularly reviewed to ensure workforce resources are aligned with organisation and community needs.

As of 2022, the Shire employed 120 full time equivalent staff to deliver services.

Please see the Shire's Workforce Plan at www.dardanup.wa.gov.au for more information.

Managing risk

The Shire of Dardanup's (Council) Risk Management and Governance Framework is comprised of Council's Risk Management Policy and Council's Risk Management Governance Framework document. It sets out the Council's approach to identification, assessment, management, reporting and monitoring of risks. All components of this document are based on AS/NZS ISO 31000:2018 Risk Management - Guidelines.

It is essential that all areas of the Council adopt these procedures to ensure:

- Strong corporate governance.
- Compliance with relevant legislation, regulations and internal policies.
- Integrated Planning and Reporting requirements are met.
- Uncertainty and its effects on objectives are understood.

This Framework aims to balance a documented, structured and systematic process with the current size and complexity of the Council.

Service area planning

Service Teams are responsible for delivering priority projects in this plan, along with existing services and facilities, to meet statutory requirements and community needs. Service Teams are continuously seeking ways to increase business efficiencies, improve the customer experience and generate greater value from their budget spend.

The following table summarises the number of employees in each Service Team, expressed as the full-time equivalent (FTE).

Directorate	Service Teams	Employees (FTE)
	Executive	2
Office of the CEO	Communications	0.8
	COVID	1
	Executive	2
	Finance	9.1
Corporate Governance	Information Services	11.4
	Governance	5.2
	Human Resources	5.3
	Executive	2
Sustainable Development	Place and Community	9.3
Sustamable Development	Development Services	14.1
	Recreation	13.4
	Executive	2
Infrastructre Services	Assets	3.8
mirastructre Services	Operations	35.4
	Planning and Design	3.5
Total		120.3

Developing the Plan

The *Local Government Act 1995* requires all local governments to plan for the future. Councils are required to adopt a 10 year Strategic Community Plan, 4 year Corporate Business Plan and Annual Budget that are integrated with asset management plans, a workforce plan and a long-term financial plan.

To streamline reporting and strengthen integration, we have combined the Strategic Community Plan and Corporate Business Plan into one succinct document - our Council Plan.

In 2022, Council embraced the FUTYR® approach to review the Strategic Community Plan and Corporate Business Plan. This is a community-led, integrated and streamlined approach designed specifically for local government. It involved:

- Desktop review of demographic trends
- \cdot Detailed review of current plans and strategies to align and integrate outcomes and actions
- \cdot Community perceptions survey and benchmarking using the MARKYT $^{\mbox{\tiny B}}$ Community Scorecard
- Series of workshops with Elected Members and staff.
- · An internal staff review of asset performance and the asset replacement lifecycle

We express our deepest thanks to all community members who assisted with development this Council Plan. We heard from a good cross section of people in the local community, including youth, families, seniors, people with disability, people with diverse cultural backgrounds, local businesses owners and managers, and representatives from local community organisations.

To track progress against outcomes in this plan, Council will monitor real and perceived performance levels from various sources. Results will be reported in the Annual Report. Please visit dardanup.wa.gov.au to access the latest Annual Report.

MARKŸT

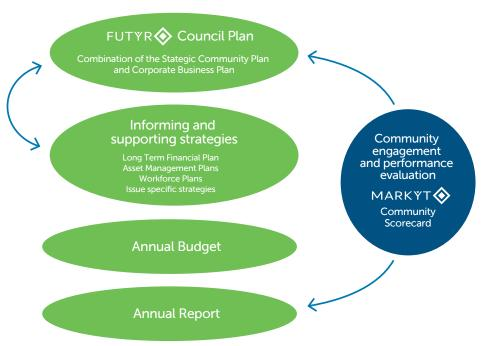
606 community members MARKŸT

Community VoiceBank

22,300 word count of ideas and suggestions



Group workshops, town meetings, community summit, online platform and expert interviews.





The Shire of Dardanup aims to participate in an independent study to monitor and benchmark performance every two years.

The Shire aims to be above the MARKYT[®] industry average and strives to be the industry leader in all areas.

This chart shows the Shire's Performance Index Score out of 100 compared to the MARKYT[®] Industry Standards. The preferred target zone is shown as coloured bars.

LEGEND

- Shire of Dardanup 2021 performance score
- Shire of Dardanup
 2011 performance score
- No change in performance from 2011 to 2021
- Target zone. Shading shows industry average to industry high from the MARKYT® Community Scorecard. For further information, visit catalyse.com.au/markyt.





Place to live	84	
Youth services and facilities	54	
Family and children services	62	
Seniors' services and facilities	61	
Disability access and inclusion	59	
Respect for Aboriginal cultures	65	
Volunteer recognition and support	59	
Safety and crime prevention	49	
Lighting of streets and public places	59	
Animal management	58	
Health and community services	68	
Sport and recreation	71	
Eaton Recreation Centre	74	
Library and information services	70	
Festivals, events, art and culture	65	
History and heritage	56	
Sustainability and climate change	51	
Conservation and environment	51	
River and waterways	56	
Waste collection services	63	
Food, health, noise, pest, pollution	56	
Natural disaster management	57	
 Growth and development 	58	
Planning and building	59	
Housing	68	
Community buildings, halls, toilets	61	0
Playgrounds, parks and reserves	71	0
Streetscapes and verges	56	
Footpaths, trails and cycleways	63	
Local roads	59	
Traffic management	60	
– Boat Ramps	70	•
Economic development	55	
Place to own or operate a business	71	
Place to visit	72	
Town centre development	63	
Education and training	56	
 Council's leadership 	55	
Governing organisation	62	
Value for money from rates	50	
Advocacy and lobbying	50	
Technology and Innovation	59	
Consultation	49	
Communication	52	
L Customer service	64	

49

Connect and celebrate with us as we journey to a healthy, self-sufficient and sustainable community.

Please reach out to a local councillor or the responsible officer at Shire of Dardanup to share your thoughts and ideas.

In person: Phone: Email: 1 Council Drive, Eaton 6232 (08) 9724 0000 records@dardanup.wa.gov.au

f 9 0

www.dardanup.wa.gov.au

Shire of Dardanup